TRAVEL INFOPACK

AEHT 2023 Vilnius locations in Google Maps here

Find your routes and plan your trip https://judu.lt/en/ or download the Trafi app. Trafi |>>

- Routes and timetables <u>here</u>.
- You will find detailed info here.
- Leaflet for travellers by Vilnius public transport can be found <u>here</u>.
- Useful information to the city guests <u>here</u>.



Your Vilniečio / JUDU card is valid on all buses and trolleybuses, except night buses, throughout the stay, only you have to **activate it first time** on a bus/tolleybus.



Taxis and ride-sharing services in Vilnius here.

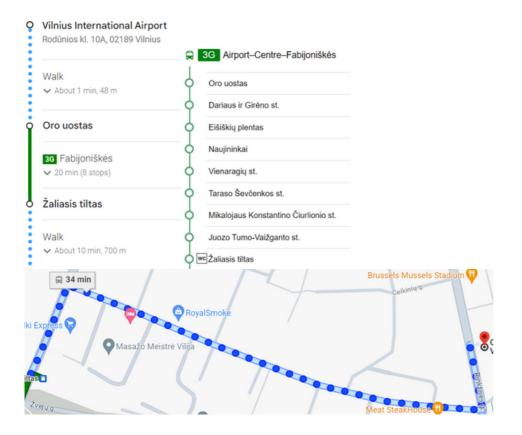
Taking a taxi from the airport to the city centre would charge you 20–30 Eur. Going by **Bolt** should cost you 10–15 Eur. There is a pick-up spot close to the exit of the airport.

Vilnius International Airport (VNO) to/from Courtyard by Marriott hotel Rinktinės g. 3, Vilnius

show in Google Maps

show in Google Maps

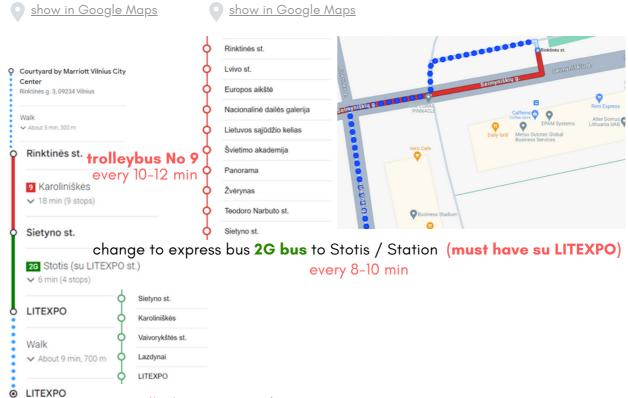
Express bus **3G** runs every 10 minutes.



Find your routes and plan your trip https://judu.lt/en/ or download the Trafi app. Trafi |>>

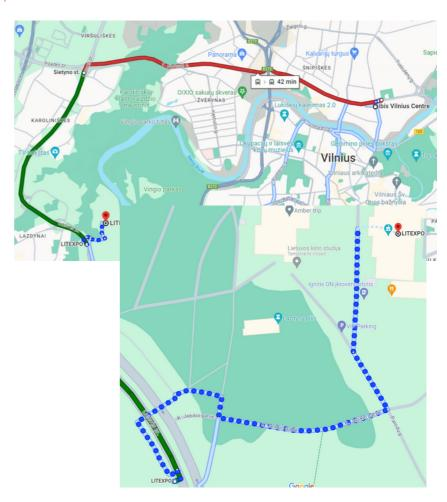


Courtyard by Marriott hotel to **Litexpo** Exhebition and Congress Centre Laisvės pr. 5, Vilnius



or trolleybus No 16, 18, bus No 54





Find your routes and plan your trip https://judu.lt/en/ or download the Trafi app. Trafi |>>



Courtyard by Marriott hotel from/to **VESK** competition location Rinktinės g. 3, Vilnius Žirmūnų g. 143, Vilnius

show in Google Maps

show in Google Maps

trolleybus No 9 every 10-12 min trolleybus No 12 every 15-20 min

